
website (www.roadrunner.travel) or call 866-343-7623. on motorcycles. Available on newsstand and by subscription; to order go to the RoadRUNNER is a bi-monthly magazine is dedicated to touring and traveling

MOTORCYCLE
TOURING & TRAVEL

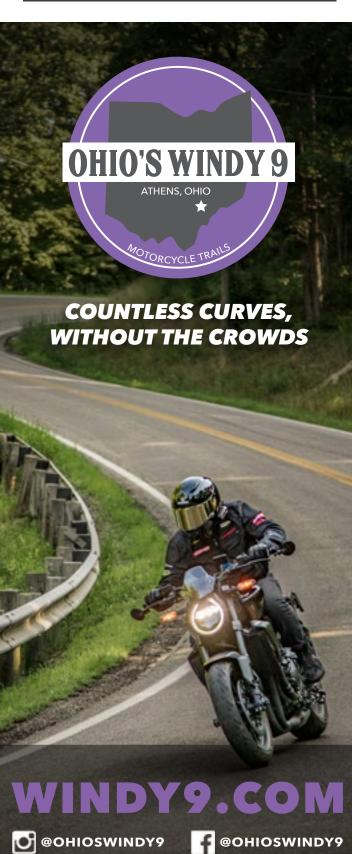
qownload the app on your phone. users. Scan the QR code for more information or to app and its 600-plus tours available to premium Each of these routes are available with turn-by-turn directions and voice guidance through the full features, sign up for a FREE two-week trial. After the trial, you may cancel, or continue using the the full that the four sources and its 6000-plus tours available to exemi-mental turns.

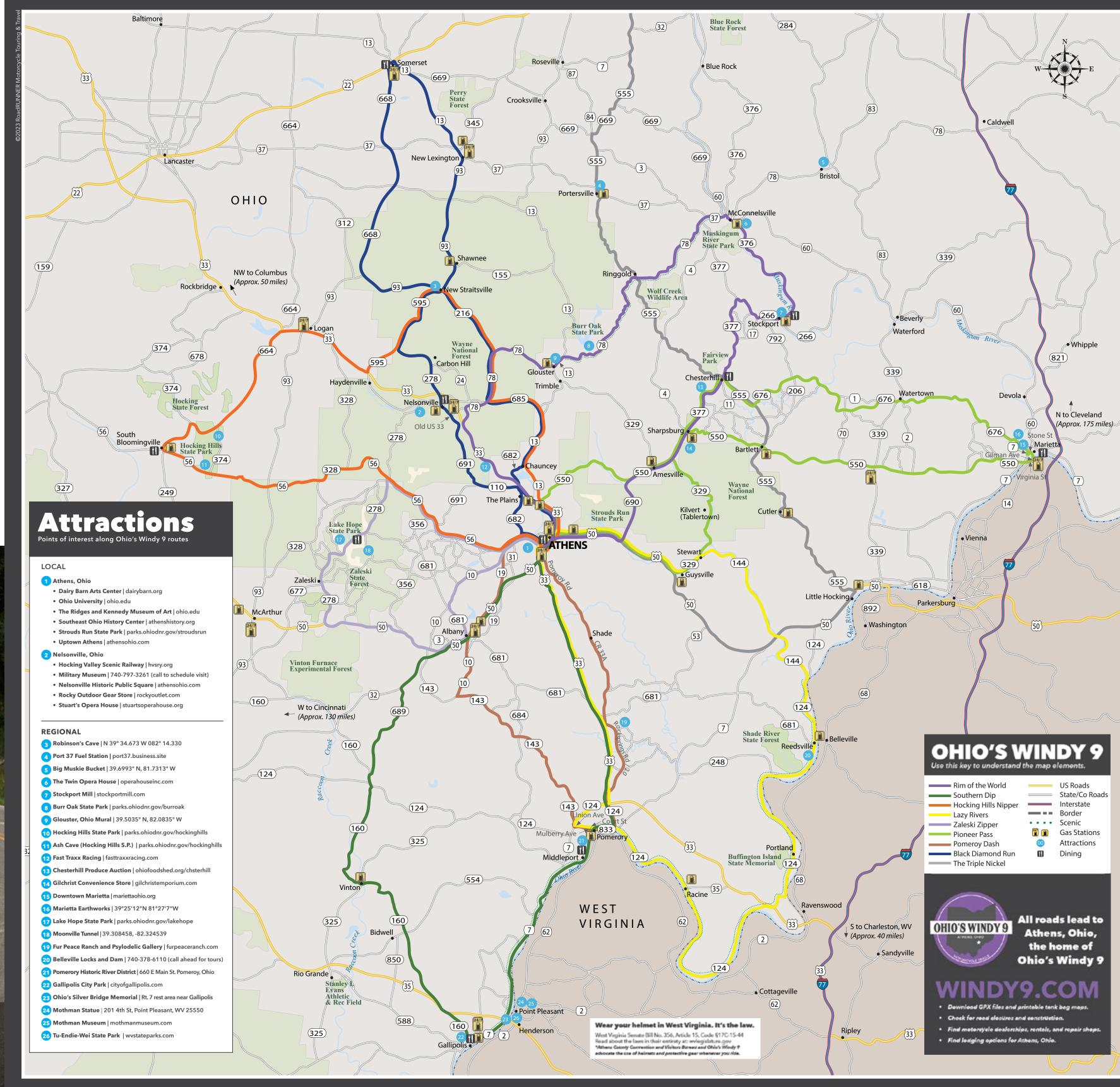


Turn-by-turn navigation via app











OHIOSWINDY9 OHIO'S WINDY 9

*All directions originate from the Athens County Visitors Center, located at: 667 E State St, Athens OH 45701

WINDY9.COM









Up, up, and away to the top of Ohio's Windy 9. Gaze upon the "Rim of the World" along the famous Route 78. Wayne National Forest, Burr Oak State Park, and the Stockport Mill highlight one of America's most popular rides!

Turn	Road	Leg Miles	Total Miles
R	E State St	2.5	2.5
Straight	US 50 E	2.1	4.6
L	690	5	9.6
R	550	6.2	15.8
Straight	377	11.3	27.1
R	266	2.4	29.5
L	To stay on 266	2	31.5
L	376	10	41.5
L	60	0.8	42.3
L	78	32.4	74.7
L	US 33 E	10.2	84.9
Exit 15	E State St	0.2	85.1

LUNCH

Stockport Mill Inn stockportmill.com 1995 Broadway Avenue Stockport, OH 43787 740-559-2822

Jackie O's Public House

22 West Union Street Athens, OH 45701 740-592-9686



Head south along the Ohio River Scenic Byway through river towns of yesteryear. Cross the mighty Ohio to spot the "Mothman" in Point Pleasant, WV, or take a break riverside at the Gallipolis City Park before turning north to more of Appalachia's scenic countryside

Turn	Road	Leg Miles	Total Miles
L	E State St	0.3	0.3
L	US 33 E (Turns into 833/124. Keep going until you reach the Ohio River.)	23.2	23.5
R	833	2.6	26.1
L	Bus 7/W Main St	1	27.1
R	Mill St	160ft	27.1
L	S 3rd Ave	0.5	27.6
R	Hartinger Pkwy/Bus 7	1.4	29
L	7/Ohio River Scenic Byway	15	44
R	160/Pine St	23.5	67.5
L	124/160	0.3	67.8
R	160	0.7	68.5
R	689	7.5	76
R	32 E	13.5	89.5
Exit	US 33 W	3.1	92.6
Exit 15	E State St	0.2	92.8

LUNCH

BLACK DIAMOND RUN

Road

E State St

US 33 E

Monserat Rd/332

682

13

93

685

93/Clark St

Main St/13

W Main St

668

93

278

691

110

682

Exit 16B US 33 W

Exit 15 E State St

LUNCH

W Canal St

US 50/32 E

78

Turn

Exit 17

3rd Exit

Hogg Haven *find info on Facebook 856 2nd Avenue Gallipolis, OH 45631 740-441-0386

DINNER Sol Island Bar and Grill 700 East State Street Athens, OH 45701 740-592-1744

Celebrate the Hocking Valley's coal heritage with a tour through the Little Cities of Black Diamonds. Turn-of-the-century upstart mining towns shimmer along this jewel of a ride. Toss in the Wayne National Forest and Nelsonville's

Historic Square for a most unforgettable run.

0.2

1.7

7.8

4.6

0.2

0.2

4.5

3.8

11

9.1

0.2

17

6.7

6.1

6.1

2.1

4.7

3.1

5.6

1.5

0.6

0.2

Leg Miles Total Miles

0.2

1.9

9.7

14.3

14.5

14.7

19.2

40.5

49.6

49.8

66.8

73.5

79.6

85.7

87.8

92.5

95.6

101.2

102.7

103.3

103.5

23



Onward through Wayne National Forest into the famous Hocking Hills region to discover one of America's most popular eco-adventure destinations. Take your time along the Hocking Hills Scenic Byway and explore a variety of unique, seasona

Turn	Road	Leg Miles	Total Miles
L	E State St	0.2	0.2
L	US 33 W	2.2	2.4
Exit 194	13 (Follow signs for 13)	8	10.4
L	Monserat Rd/332	0.2	10.6
R	93	0.2	10.8
L	685	4.5	15.3
R	78	3.8	19.1
L	216	6.4	25.5
L	595	8.9	34.4
R	US 33 W	6.8	41.2
Exit	664 South	15.4	56.6
L	56 E	31.5	88.1
R	682	1.5	89.6
Straight	US 50 E	1.9	91.5
Exit 16B	US 33 W	0.3	91.8
Exit 16A	US 33 W	0.3	92.1
Exit 15	E State St	0.2	92.3

LUNCH

Jimbo's Burgers and Beer 23356 State Route 56 South Bloomingville, OH 43152 740-332-2337 Casa Nueva

casanueva.com 4 W. State Street Athens, OH 45701 740-592-2016



Cruise alongside the Hocking River to its confluence with the Ohio. See some great modern engineering as you pass many Ohio River locks and dams. Visit the biker-friendly town of Pomeroy, featuring region's best views of the Ohio River.

Turn	Road	Leg Miles	Total Miles
R	E State St	2.5	2.5
Straight	US 50 E	6.8	9.3
L	329	2.6	11.9
R	144	14.1	26
R	124 W/Ohio River Scenic Byway	45.1	71.1
Straight	833	1.6	72.7
R	Court St	220ft	72.8
L	2nd St	100ft	72.8
R	Mulberry Ave	0.4	73.2
L	Union Ave	1.4	74.6
R	7	3.2	77.8
L	US 33 W	20.9	98.7
Exit 15	E State St	0.2	98.9

LUNCH

Court Grill thecourtgrill.com 112 Court Street Pomeroy, OH 45769 740-992-6524 Purple Chopstix

purplechopstix.com 371 Richland Avenue Athens OH 45701 740-592-4798



LUNCH

Get a perfect snapshot of the true Ohio riding experience on this short route. Zip though the curvy roads or take it slow. Explore Lake Hope State Park, Zaleski State Forest, or navigate the gravel road to the popular Moonville Tunnel.

Turn	Road	Leg Miles	Total Miles
L	E State St	0.3	0.3
L	US 33 E	1.7	2
Exit 17	682	2.1	4.1
L	56/Union St	1.7	5.8
L	Radford Rd/19	1.2	7
R	Baker Rd/10	5.5	12.5
L	681	2.7	15.2
R	US 50 W	11.2	26.4
R	278	13.2	39.6
R	56	12.5	52.1
R	682	5.6	57.7
Exit	US 50/32 E	1.5	59.2
Exit 16B	US 33 W	0.6	59.8
Exit 15	E State St	0.2	60

Lake Hope Lodge Larry's Dawg House larrysdawghouse.com 410 W Union Street lakehopelodge. 27331 OH-278 Athens, OH 45701 740-592-3819 McArthur, OH 45651 740-596-0601



Majestic rolling hills are showcased along this challenging trek. You'll get a glimpse of State Route 555, aka The Triple Nickel, as you breeze by ridge top farms and orchards on your way to and from the rivertown of Marietta, Ohio.

Turn	Road	Leg Miles	Total Miles
L	E State St	0.2	0.2
L	US 33 W	2.2	2.4
R	550	14.5	16.9
Straight	377 (in Sharpsburg)	4.8	21.7
R	555	3.3	25
L	676	26.3	51.3
L	7	0.2	51.5
R	Stone St/Gilman Ave	0.1	51.6
R	Gilman Ave (turns into Virginia St)	1.6	53.2
L	550	28.2	81.4
L	329	12.1	93.5
R	US 50 W	9.5	103
R	US 33 W	0.3	103.3
Exit 15	E State St	0.2	103.5
R	US 33 W	0.3	103.3

LUNCH

Boathouse BBQ 218 Virginia Street Marietta, OH 45750 740.373.3006

Shade on East State Athens, OH 45701 740-566-1009



Old US 33 takes riders back in time by navigating the main historic thoroughfare connecting Athens to the Ohio River. Fill the belly and the bike in Pomeroy before heading deep into Ohio's Appalachian

Turn	Road	Leg Miles	Total Miles
L	E State St	0.3	0.3
L	US 33 E	1.7	2
Exit 17	682 to Richland Ave	0.7	2.7
	3rd Roundabout exit	1.1	3.8
L	Old Rte 33	13.2	17
R	681	0.3	17.3
R	US 33 E	0.7	18
R	20/Rocksprings Rd	7	25
R	Crew Rd	0.5	25.5
R	25/Pomeroy Pike	0.6	26.1
L	833/124	1.7	27.8
R	833	1.6	29.4
R	Court St	220ft	29.4
L	2nd St	100ft	29.5
R	Mulberry Ave	0.4	29.9
L	Union Ave	1.4	31.3
R	7/Ohio River Scenic Byway	0.4	31.7
L	143	14.2	45.9
R	10/State Farm Rd	4.3	50.2
Straight	McCoy Ave	0.3	50.5
R	US 50 E	4.6	55.1
L	19/Radford Rd	2.5	57.6
R	56	1.7	59.3
R	682	1.9	61.2
Exit	US 50 E	1.5	62.7
Exit 16B	US 33 W to Exit 15/State St	0.6	63.3

LUNCH River Roasters Coffee Co.

102 West Main Street Pomeroy, OH 45769 740-691-5015 Miller's Chicken

235 W State Street Athens, OH 45701

740-593-6544

Strong & Co *find info on Facebook 107 E. Main Street Somerset, OH 43783 740-836-3105

The Mine Tavern theminetavern.com 14 Public Square Nelsonville, OH 45764 740-753-3638



Road

Turn

Test your skills on OH 555, also known as The Triple Nickel. Considered the most technically challenging road in the region, this ride is not for beginners. For the rest of you, get ready for one of the best rides of

Leg Miles Total Miles

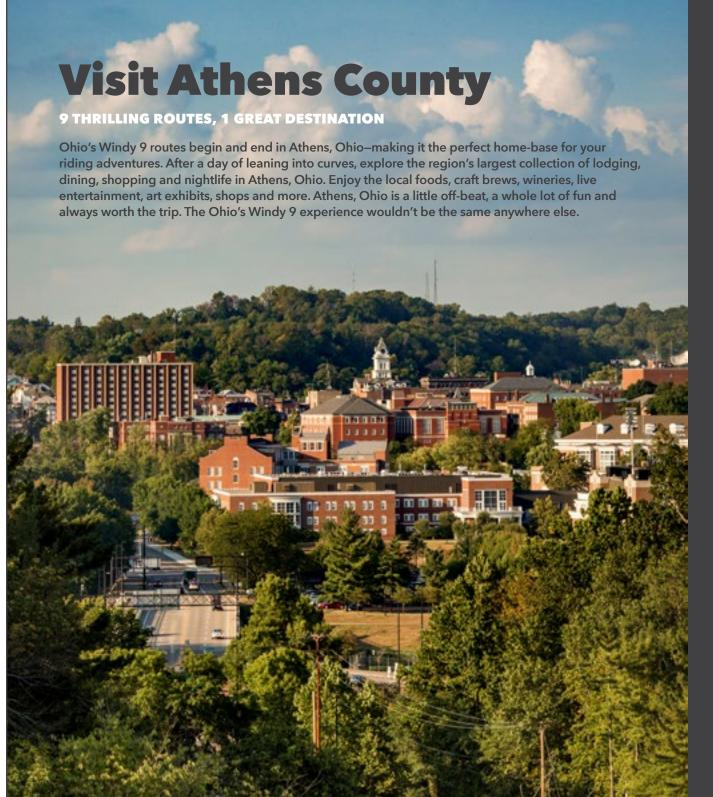
	E State St	2.5	2.5
Straight	US 50 E	24.5	27
L	555	65 miles to Zanesville	92
	You'll	find hundreds o	f turns along Rt. 5:
	TO STATE OF THE PARTY OF THE PA		



LUNCH **Triple Nickel Diner** 1060 High St. Chesterhill, OH 43728

740-554-3299

O'Betty's Red Hot! obettys.com 15 West State Street Athens OH 45701 740-589-6111



HOTELS & MOTELS

Athens Central Hotel 88 E. State St., Athens 740-595-0500

330 Columbus Rd., Athens 740-593-6655

Fairfield Inn & Suites 924 E. State St., Athens 740-589-5839

Hampton Inn 986 E. State St., Athens 740-593-5600

hamptoninn3.hilton.com **Highlander Motel** 420 W. Union St., Athens 740-593-6449

Holiday Inn Express Athens 555 E. State St., Athens 740-592-4640

Knights Inn 997 E. State St., Athens 740-593-5565 redlion.com Ohio University Inn &

Hometown Inn 100 Albany Rd., Athens

740-594-2294

Conference Center 331 Richland Ave., Athens 866-593-6661 ouinn.com

20 Home Street , Athens 740-594-3000 choicehotels.com Super 8

Quality Inn of Athens

2091 E. State St., Athens 740-594-4900

Sunset Motel 135 Columbus Rd., Athens 740-593-3302 athensohio.com

UNIQUE LODGING

Visit ATHENSOHIO.COM or scan this QR code to view the complete directory of lodging options for Athens County, Ohio



PLANNING A GROUP RIDE?

Contact the Athens County Convention and Visitors Bureau for lodging and event planning assistance.

800-878-9767 | 740-592-1819 | ATHENSOHIO.COM

discharge Athens County Convention and Visitors Bureau from any and all claims, de ing the motorcycle/vehicle that you will be operating on this ride. The vehicle that you will